Department of Environmental Affairs and Development Planning Fahd Said Directorate: Environmental Law Enforcement

Western Cape Government

**REFERENCE:** 14/1/1/E2/7/6/4/0815/23

**ENQUIRIES:** Fahd Said

EMAIL: admin@volmoed.co.za

Fahd.Said@westerncape.gov.za Tel: 021 483 8313

The Volmoed Trust

Attention: Mr John de Gruchy (in your capacity as a Trustee of the Trust)

## PRE-COMPLIANCE NOTICE

Dear Sir

## INTENTION TO ISSUE A COMPLIANCE NOTICE IN TERMS OF SECTION 31L OF THE NATIONAL ENVIRONMENTAL MANAGEMENT ACT, 1998

- During an investigation into allegations of the commencement of a listed activity in contravention of section 24F of the National Environmental Management Act, 1998 ("NEMA"), a site inspection was conducted at Portion 1 of Volmoed Farm 586, Hermanus, by an Environmental Management Inspector from the Department on 23 January 2023, which confirmed clearing of indigenous vegetation did occur on the aforesaid property.
- 2. In addition to the above site inspection, a further desktop investigation was conducted using aerial imagery, which confirmed that you have commenced

with the clearing of indigenous vegetation without the requisite environmental authorisation from the Department.

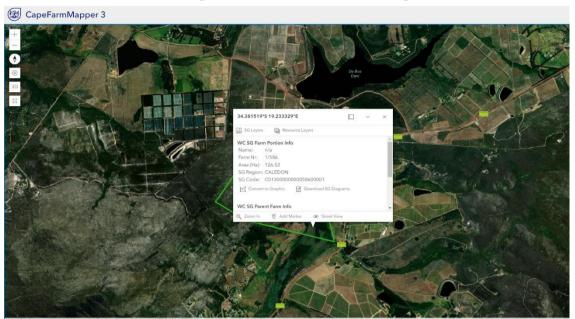
Page 1 of 8 <u>www.westerncape.gov.za</u>

Department of Environmental Affairs and Development Planning

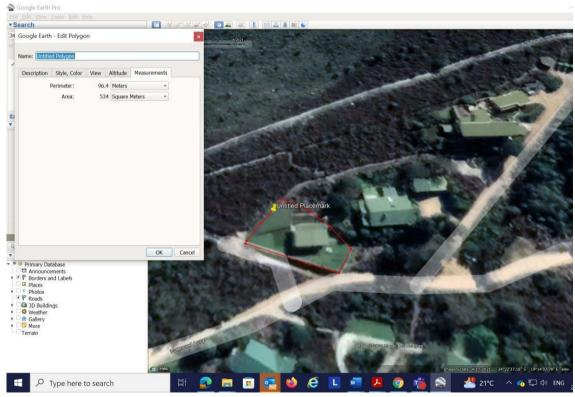
Complaints: <u>Law.Enforcement@westerncape.gov.za</u>

V1\_2021/11

## [34°22'37.33"S; 19°14'6.15"E]



Aerial image 1: Location of the property where the alleged illegal activity commenced.



Page **2** of **8** <u>www.westerncape.gov.za</u>

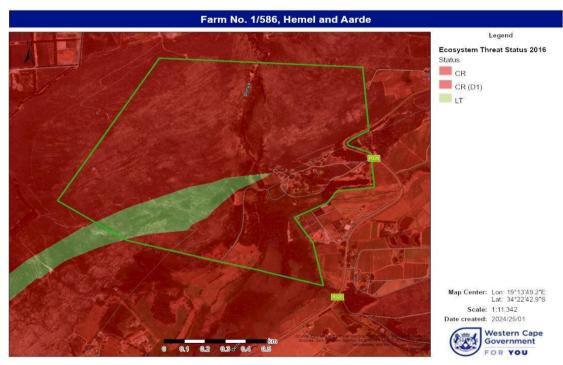
Department of Environmental Affairs and Development Planning

Complaints: <u>Law.Enforcement@westerncape.gov.za</u>

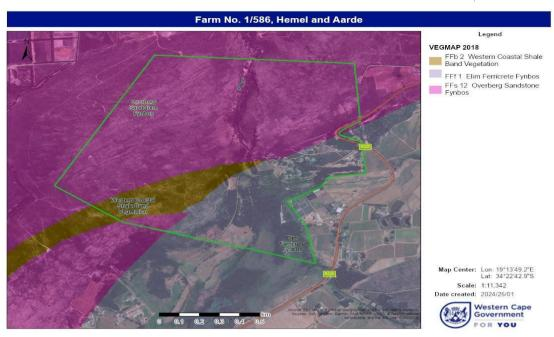
Aerial Image 2: An image of the area that was cleared and planted with grass highlighted by the red polygon. The area that was cleared is 534m<sup>2</sup> in size.



Aerial image 3: An image of the area that was cleared highlighted by the red polygon. The area that was cleared is 133m<sup>2</sup> in size.



Resource layer map 1: Ecosystem Threat Status map. The vegetation type is regarded as critically endangered vegetation.



Resource layer map 2: According to CapeFarmMapper, the dominant vegetation type on the property is the Overberg Sandstone Fynbos and Elim Ferricrete Fynbos.

- 3. In terms of section 24F of the NEMA, no activity listed in the Environmental Impact Assessment ("EIA") Regulations Listing Notice 3 of 2014 may commence without environmental authorisation from the competent authority.
- 4. Considering the evidence before me, there are reasonable grounds to believe that Volmoed Trust have commenced the following listed activities without environmental authorisation:

## EIA Regulations Listing Notice 3 of 2014:

Activity no. 12:

The clearance of an area of 300 square metres or more of indigenous vegetation except where such clearance of indigenous vegetation is required for maintenance purposes undertaken in accordance with a maintenance management plan.

- i. Western Cape
- i. Within any critically endangered or endangered ecosystem listed in terms of section 52 of the NEMBA or prior to the publication of such a list, within an area that has been identified as critically endangered in the National Spatial Biodiversity Assessment 2004; ii. Within critical biodiversity areas identified in bioregional plans;
- iii. Within the littoral active zone or 100 metres inland from high water mark of the sea or an estuarine functional zone, whichever distance is the greater, excluding where such removal will occur behind the development setback line on erven in urban areas;
- iv. On land, where, at the time of the coming into effect of this Notice or thereafter such land was zoned open space, conservation or had an equivalent zoning; or
- On land designated for protection or conservation purposes in an ٧. Environmental Management Framework adopted in the prescribed manner, or a Spatial Development Framework adopted by the MEC or Minister.



Photo 1: The area that was cleared to place the container is approximately 534m2 in size.

Complaints: Law.Enforcement@westerncape.gov.za

Pre-Compliance Notice



Photo 2: The area that was cleared to place the container is approximately 133m2 in size.

- 5. In terms of section 49A of the NEMA it is an offence to commence a listed activity without environmental authorisation. A person convicted of such an offence is liable to a fine not exceeding R10 million or to imprisonment for a period not exceeding 10 years, or to both such fine and such imprisonment.
- 6. As such, the Volmoed Trust is hereby given notice of the Department's intention to issue you with a Compliance Notice in terms of section 31L of the NEMA, which will instruct you to:
  - 6.1. immediately cease the above listed activities;
  - 6.2. investigate, assess and evaluate the impact that the listed activity has / has had on the environment;
  - 6.3. rehabilitate the entire site to its original condition; and
  - 6.4. carry out any other measure necessary to rectify the effects of the unlawful activity.

Pre-Compliance Notice

7. Furthermore, failure to comply with a Compliance Notice is an offence in terms

of section 49A(1)(k). A person convicted of failing to comply with a

Compliance Notice is liable to a maximum fine of R5 million and/or 5 years

imprisonment or both such fine and such imprisonment.

8. You are afforded a period of **7 (seven) calendar days** from the date of receipt

of this Pre-Compliance Notice to make written representations to the

Department as to why a Compliance Notice should not be issued.

9. If you inform the Department, in respect of paragraph 7 above that you intend

to rectify the non-compliance, you must submit to the Department for

approval, within 30 (thirty) calendar days of receipt of this Pre-Compliance

Notice, a rehabilitation plan compiled by a suitably qualified and experienced

independent environmental assessment practitioner, which must include the

following:

8.1 assessment and evaluation of the impact on the environment; and

8.2 identification of proposed remedial and/or mitigation measures.

10. If the above plan is approved by the Department, you will be obliged to take

the necessary remedial / mitigation measures at your own cost.

11. Approval of the above report by the Department does not remedy the

unlawful commencement of the above activity, which remains unlawful in

terms of section 49A(1) (a) and/or (d) of the NEMA.

12. If you wish to continue with the listed activity you may apply for environmental

authorisation by way of a section 24G ("s24G") application. However, such

application does not constitute permission to continue with the listed activity,

which remains unlawful unless environmental authorisation is granted.

Pre-Compliance Notice

13. Should you choose to apply in terms of s24G on the NEMA, you must submit to

the Department for approval, within 30 (thirty) calendar days of receipt of this

Pre-Compliance Notice, a project schedule compiled by a suitably qualified

and experience independent environmental assessment practitioner. The

project schedule must clearly stipulate the time frames in terms of the s24G

process and by when a s24G application will be submitted to the

SubDirectorate: Rectification.

14. Notwithstanding the section 24G application, the Department may issue a

Compliance Notice and/or commence criminal proceedings should

circumstances so require.

Mr A. Bassier

**Director: Environmental Law Enforcement** 

Grade 1 Environmental Management Inspector

Date: 30/05/2024

Cc:

1. Mathilda Roos Email: <u>manager@volmoed.co.za</u>

2. Marbe Coetzee (Development Management) Email: Marbe.Coetzee@westerncape.gov.za